ENVIRONMENTAL DATA AT YOUR FINGERTIPS,

HOW AN ARCGIS ONLINE SUBSCRIPTION IS USED TO MEET DEQ'S DATA SHARING NEEDS

Amy Brittain

Oklahoma Department of Environmental Quality

OKSCUAG

September 23, 2014

WHAT IS ARCGIS ONLINE?

 ArcGIS Online is a collaborative, cloud-based platform that allows members of an organization to use, create, and share maps, apps, and data, and access authoritative basemaps by Esri and its partners.



WHY ARCGIS ONLINE?

 Needed an easy way to make web maps of important new data sets

Land Protection × 🗅 IC Viewer × 💭	Normal State (Second S	
← ⇒ C 🗋 www.deq.state.ok.us/lpdnew/ICviewer.html		☆ =
		Skip to Main Content
Oklahoma Department of Environmental Quality RULES & REGU	LATIONS PUBLICATIONS & FORMS PROGRAMS	#100-11-1-1-1-1-1-1-1-1-1-1-1-1-1-1-1-1-
air quality • water quality • land protection • state environmental labor	ratory servicos • environmental complaints & local servicos	
LAND	Institutional Controls Web Viewer for Brownfields, VCP, SCAP, and Superfund The DEQ has a mandatory recordable notice (seed notice) statute in its Environmental Quality Code (27A Oklahoms Statutes 5 -7-123). When a response action is taken at a superfund site, or when a risk based cleanup action is taken at a remediation site, we are required by law to file a notice of remediation in the county, land records. This may adjusply all Brownfield's, Voltardy Cleanum, SCAP, and Superfund sites that have had institutional controls placed on the property and all sites that have been awarded a Brownfield Certificate through the DEQ's Brownfield's Program. By clicking on each site, a pop-up window will open which has links to the documents that outline the land use controls placed on the property, and provide the full and complete legal description should be used to identify the location and size of a site. Every precaution has been taken to ensure that the location is properly placed on the map; however, data errors may occur.	
	These pages last modified January 7, 2014	
1	Cetals j Legend Q, Find address or place	

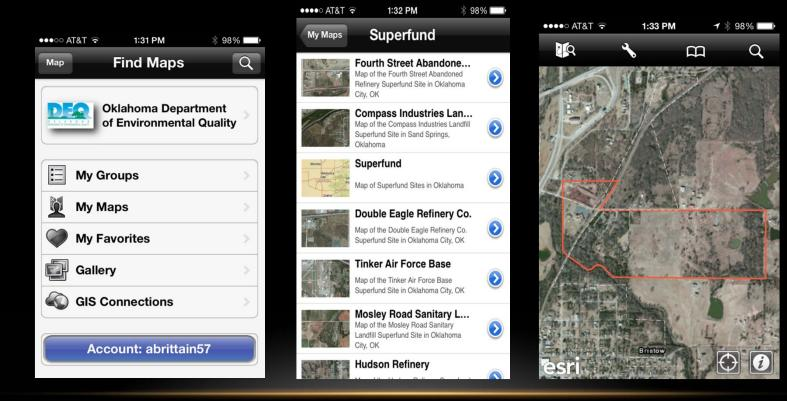
ADVANTAGES

- Can quickly make web maps and apps
- Can do work without using IT development staff
- Can upload data layers from ArcGIS Server
- Can share maps inside organization only



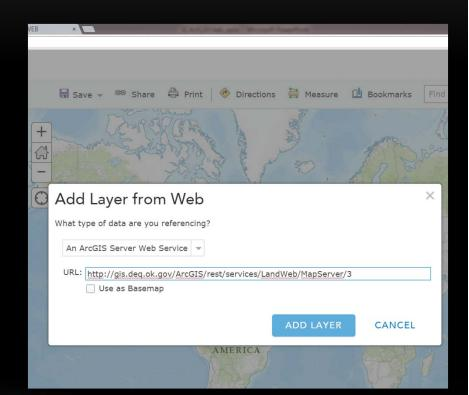
ADVANTAGES

- Can see maps on iOS devices
- Can see maps in the field on mobile devices



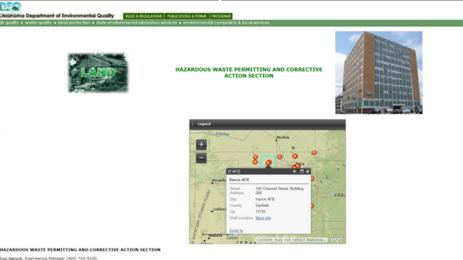
CHALLENGES FOR FULL IMPLEMENTATION

- ArcGIS Online updates can cause maps to stop working
- Adding/deleting data layers in ArcGIS Server can cause problems with maps
- Finding/training new users in each Division/Program

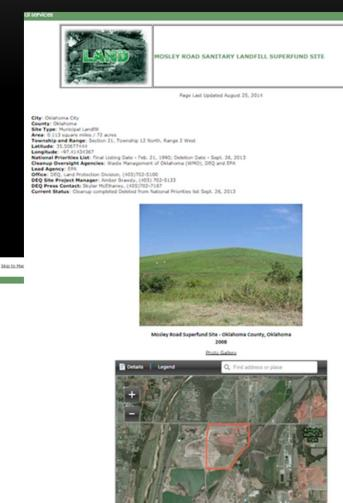


SET UP PROCESS

- Started with individual licenses in 2011
- ESRI online classes
- Audited website for places where imbedded maps could be used

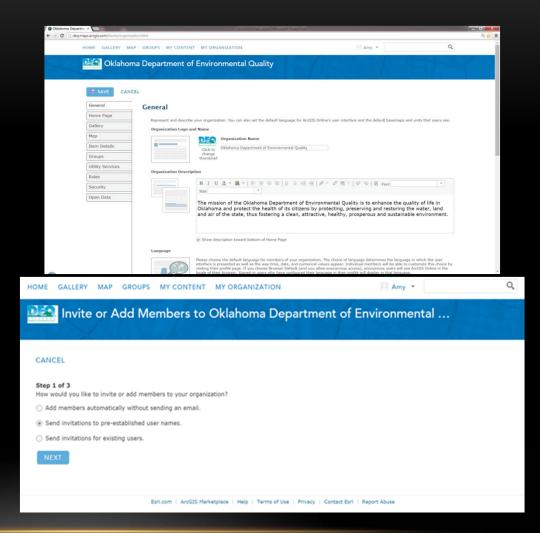






SET UP PROCESS

- April 2013, DEQ purchased an organizational subscription
- Set up DEQ homepage
- Invited users
- Set up Groups
- Tested out the available features!



ORGANIZATION

		No. of Concession, Name			
naps.arcgis.com/home/organization.html					
HOME GALLERY MAP GROUPS MY CONTENT	MY ORGANIZATION			Amy	• Q
PER Oklahoma Department of E	invironmental Quali	ty			
🞄 EDIT SETTINGS 🛛 🗟 INVITE MEMBERS 🛛 😵	VIEW STATUS 🛛 VIEW SYS	STEM HEALTH			Subscription Status
Viewing: Current Members			Search for Name	Q	7,580 credits remaining Expires: 7/1/15 RENEW
Anne Dritterie	Username	Last Login	Role	Action	ID: 4827634942
Amy Brittain	abrittain57	Sep 4, 2014		~ <u>{ộ</u> t -	Find
Brooke Holleman	Brooke.Holleman_DEQ	Jun 26, 2014	Publisher	·	The most viewed items in the
Chris Monk	chris.monk_DEQ	Not yet	Publisher	~ <u>jö</u> r-	organization
Ferrella March	Ferrella.March_DEQ	Aug 13, 2014	User		The last items added to the organization
Heather House	Heather.House_DEQ	Sep 4, 2014	Publisher	✓ ¹ / _Q ² ·	The items added to the organization that are public
Heather Mallory	brownfields_DEQ	Not yet	Publisher	y	The organization's groups
Jaret Martin	Jaret.Martin_DEQ	Aug 22, 2014	User		The organization's groups that are public
Joe Long	Joe.Long_DEQ6	Sep 3, 2014	Publisher	· ģ.	The organization's registered apps
Matthew Johnson	Matthew.Johnson_DEQ	2 Aug 29, 2014	Publisher	✓ ¹ / ₂ / ₂ ·	
Matthew Wormus	matthew.wormus_DEQ) Sep 4, 2014	Publisher	- 袋·	Featured Groups
					National Maps for USA
					Esri Maps and Data

Landsat Community

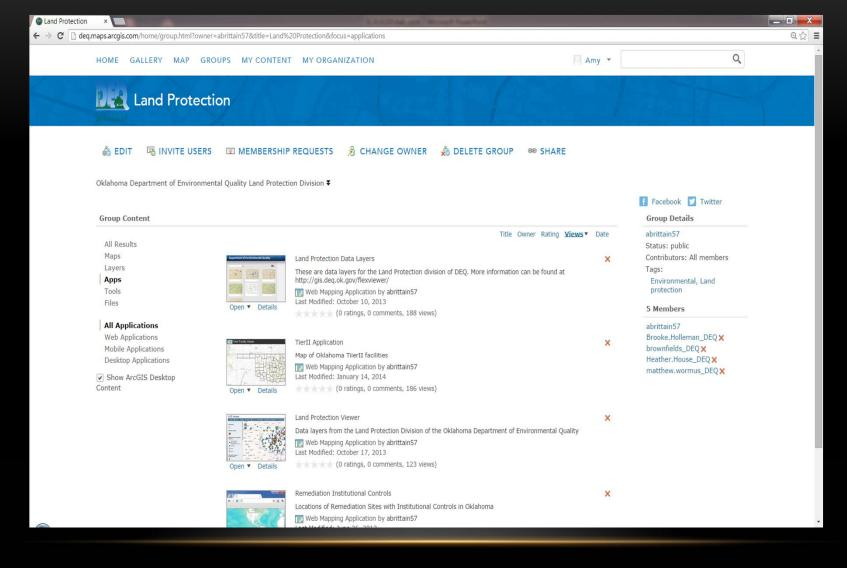
Web Application Templates

GROUPS

Groups ×				_ 0 <mark>_</mark> X
← → C 🗋 deq.maps.ar	cgis.com/home/groups.html			Q 😭 🛛
ном	E GALLERY MAP GROUPS	MY CONTENT MY ORGANIZATION	🕅 Amy 👻	Q
	My Groups	1/2 / Bullet All Stars		
68 	CREATE A GROUP			
Show	w	You are a member of 4 groups	Find	
Ow Ow	My Groups med by Me med by Others	Department of Environmental Quality created by Brooke.Holleman_DEQ on November 22, 2013	The organization's groups The organization's groups that are public	
Wit	th New Membership Requests	Details DEQ_WEB created by matthew.wormus_DEQ on March 12, 2014	Featured Groups National Maps for USA Esri Maps and Data	
		ECLS Within this group we can test the Collector App for ArcGIS on mobile devices with ECLS data. Created by Heather.House_DEQ on August 20, 2014	Community Basemaps Landsat Community	
		Land Protection Oklahoma Department of Environmental Quality Land Protection Division created by abrittain57 on June 21, 2013	Web Application Templates ArcGIS for Local Government	

Esri.com | ArcGIS Marketplace | Help | Terms of Use | Privacy | Contact Esri | Report Abuse

GROUPS



SHARING

LLS_Test3 ×		CALIFORNIA WAS Read for the		- 6
C deq.maps.arcgis.com	m/home/item.html?id=b24af47666b449bf82ff0	i63e1d2b6e8dc		ର ଚୁ
HOME G	ALLERY MAP GROUPS MY COP	NTENT MY ORGANIZATION	Amy 👻	Q,
ECLS_	Test3			
8	Testing to see if dom			
	***** (0 ratin			
	Facebook 💟 Tv	witter Character Hankel And Alaster		
S. 1 .		Share the item(s) with:		
		Everyone (public)		
	🕹 SHARE 📝 EDIT 🛛 X DE			
		✓ These groups:		
Descript	tion	Department of Environmental Quality DEQ_WEB ECLS Land Protection		
Map Co	ntents			
	- ECLS_Complaints:	These settings will replace the current settings.		
	 ECLS_Complaints: rvices1.arcgis.com/ITtWh5MaoQucXt9D/arc 			
Topographic		OK CANCEL		
	 rvices.arcgisonline.com/ArcGIS/rest/service			
Properti	ies			
Shared with	ECLS			
Tags				
Credits				
Size	2 KB			
Delete Prote				
Save As	Enabled			
Offline Mode	Enabled			

- Can share maps/apps with everyone or just one of your groups
- Must be shared with everyone if on public web site as a map or web app
 - For use in GPS
 Collector app share through Groups

MY CONTENT ORGANIZATION

deq.maps.arcgis.com/home/content.html

HOME GALLERY MAP GROUPS MY CONTENT MY ORGANIZATION

My Content

🕂 🕂 Add Item 🐮 Create Map 🐮 Create Layer 👶 Share 🗡 Delete 🖴 Move 👻 🍰 Change Owner

c)		▲ Title		Туре	Modified	Shared
Service Servic		DEQ Map Gallery		Web Mapping Application	Mar 11, 2014	Everyone
abrittain57 (Home) Applications		Land Protection Data Layers	\odot	Web Mapping Application	Oct 10, 2013	Everyone
🗃 Data		Land Protection Viewer		Web Mapping Application	Oct 17, 2013	Everyone
🖮 Maps 🚞 Superfund		Remediation Institutional Controls	\odot	Web Mapping Application	Jun 26, 2013	Group
		TierII Application		Web Mapping Application	Jan 14, 2014	Everyone

🛛 Amy 💌

Q

-			
~	з.	1	
9		ι.	

Folders

n	н	L	

Maps

Layers

Apps

Tools

Files

WEB APPLICATIONS

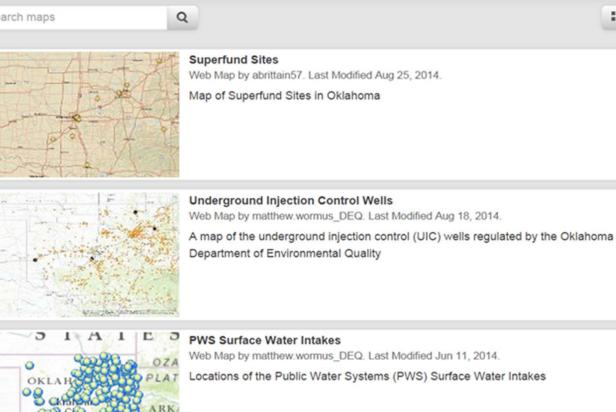
RE

DEQ Map Gallery

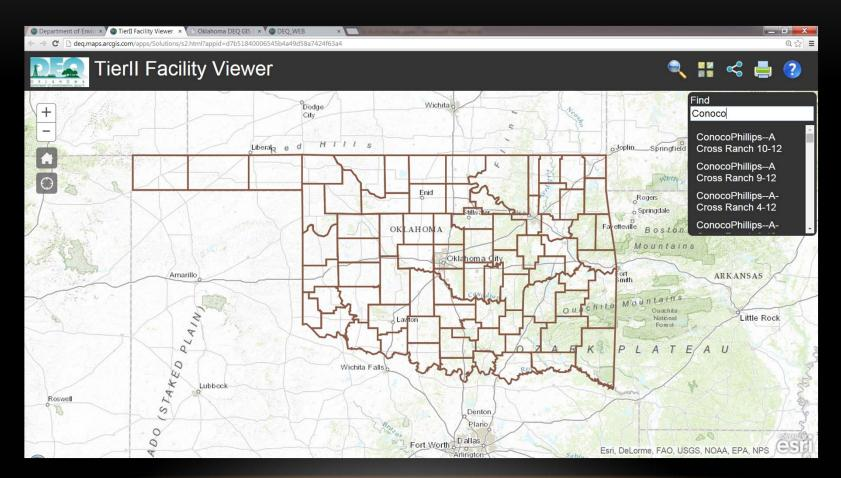
Dallas



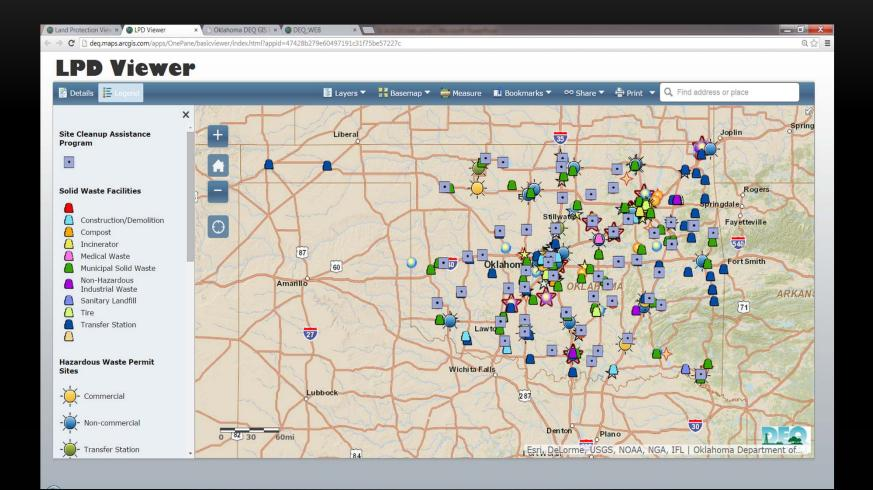
 $\boldsymbol{\nu}$



WEB APPLICATIONS



WEB APPLICATIONS



COLLECTOR GPS MOBILE APP

1:34 PM

1 97% 🗔

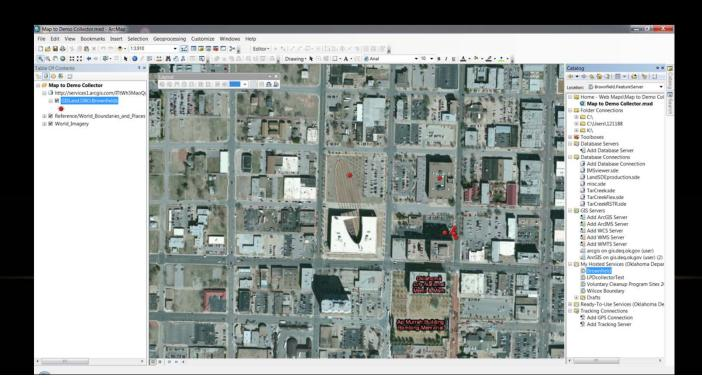
More

•••• AI&I 🗢	1:33 PM	7 * 9	07% ₽			•
All Maps		Q	$\stackrel{\frown}{\Box}$		Maps	\bigcirc
	All On De	vice	7 maps		-	T:n
	Map to De Collector	emo				
7/21/14 Amy	y Brittain	Ą	í	and the second		A Service
On Device	Map_For_	Wes		Contract of the	N.	Ĩ
Synced 8/22/1	4, 11:27 AM		í			
E D S T A T oktanova Otkanova Otkaroma Otkaroma	Heather_T	est_Ma	p			
8/21/14 Hea	ther House	\bigcirc	(\mathbf{i})		of the party of	

●●●●○ AT&T 🛜	1:34 PM	4	/ 🕴 97% 🗔
Cancel క్సి	s.	\bigcirc	Submit
Location No valid Lo			
OBJECTID			>
Facility_N			>
SiteID			>
Date_filed			>
Book_Numbe			>
Pages			>
Document			>
Mike Beavers			>

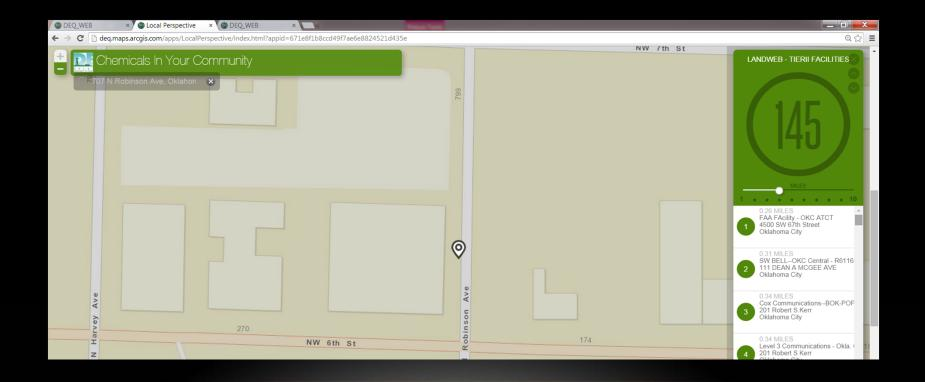
COLLECTOR GPS MOBILE APP

- Works on Android and iPhone devices
- Allow edits to layers before uploading in ArcGIS Online
- Share maps with your internal Group
- Allow edits to layers before Can attach photos to points



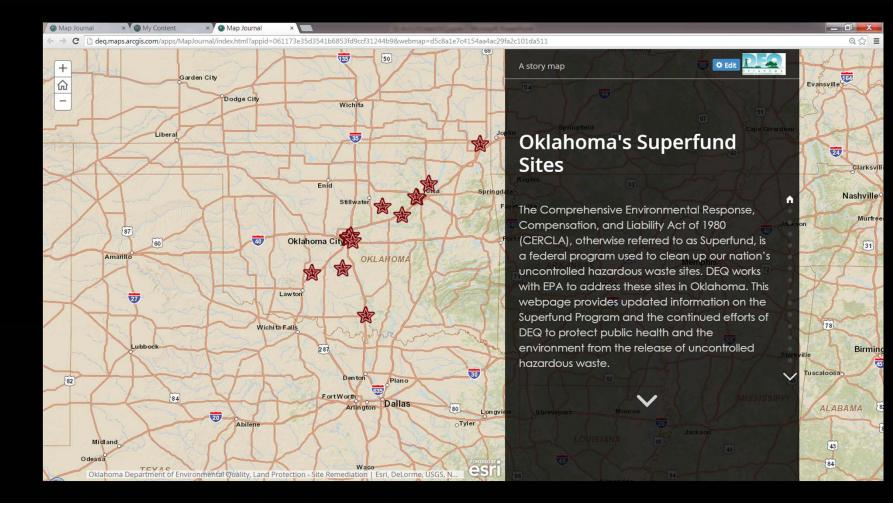
FUTURE PROJECTS

• More customized web applications!



FUTURE PROJECTS

Story maps



DEQ.MAPS.ARCGIS.COM/HOME/INDEX.HTML



QUESTIONS?

Amy Brittain Environmental Programs Manager Site Remediation Section Land Protection Division Oklahoma Department of Environmental Quality 405-702-5157 Amy.Brittain@deq.ok.gov